Intersection Vehicle Traffic Count Data



Major Road:Marigold RdMinor Road:Daffodil Ave

Municipality: District of Saanich

File Name: 1013248 - Marigold Rd and Daffodil Ave.xlsx

Location #: TIN001312 **Count ID:** 2022031

Date: October 26, 2022

Day-of-week: Wednesday

Intersection Type: 4-leg

Signalized: Wednesday

Overcast with

Scattered

Weather: Showers, 12°

Vehicle Classification: Car, Trucks, Pedestrian, Bikes

Time of Day	Start	End	Duration
AM	07:30	09:30	02:00
MD	ı	•	-
PM	14:00	18:00	04:00
Total	07:30	18:00	06:00

Notes

Comments

Wed Oct 26, 2022

Full Length (7:30 AM-9:30 AM, 2 PM-6 PM)

All Classes (Motorcycles, Lights, Single-Unit Trucks, Articulated Trucks, Buses, Pedestrians, Bicycles on Road,

Bicycles on Crosswalk)

All Movements

ID: 1013248, Location: 48.469323, -123.398981, Site Code:

TIN001312



McElhanney

Provided by: McElhanney Kamloops 710 Laval Crescent, Kamloops, BC, V2C5P3, CA

Leg	Marigo						Daffodi					Marigo					Daffodil A	ve			
Direction	Southbo						Westbo				- 1	Northbo				- 1.	Eastbound				
Time	R	T	L		App		R	T	LU			R	T	L U	App	Ped*	R T			Ped*	-
2022-10-26 7:30AM	0	40	0		40	2	0	0	3 (4	0	41	0 0	41	0	0 0		1	0	_
7:45AM	0	43	1		44	1	4	0	4 (6	1	52	0 0	53	0	1 0		2	0	_
Hourly Total	0	83		0	84	3		0	7 (10	1	93	0 0	94	0	1 0		3	0	-
8:00AM	2	48	0		50	1	3	0	2 (10	0	46	0 0	46	2	1 0		1	1	1
8:15AM	1	63	0	0	64	1	3	0	2 (13	1	84	0 0	85	0	0 0		1	1	1
8:30AM	0	52	1	0	53	0	_	0	2 (5	1	90	0 0	91	1	0 0		0	1	1
8:45AM	0	56	0	0	56	0	2	0	1 () 3	1	1	72	0 0	73	0	0 0	1 0	1	0	1
Hourly Total	3	219	1	0	223	2	9	0	7 (16	29	3	292	0 0	295	3	1 0	2 0	3	3	5
9:00AM	2	63	3	0	68	0	0	0	0 (0	3	0	50	0 0	50	0	0 0	1 0	1	0	
9:15AM	0	32	1	0	33	0	0	0	2 () 2	1	0	26	0 0	26	4	3 0	0 0	3	1	
9:30AM	0	0	0	0	0	0	0	0	0 (0	0	0	0	0 0	0	0	0 0	0 0	0	0	
Hourly Total	2	95	4	0	101	0	0	0	2 () 2	4	0	76	0 0	76	4	3 0	1 0	4	1	:
2:00PM	1	34	1	0	36	0	0	0	1 () 1	1	1	27	0 0	28	1	0 0	0 0	0	0	Г
2:15PM	0	29	0	0	29	0	0	0	1 (1	2	46	0 0	48	0	1 0	1 0	2	0	
2:30PM	2	55	1		58	1	1	0	2 (3	0	48	0 0	48	0			2	0	-
2:45PM	1	61	0		62	0	_	0	1 (2	1	64	0 0	65	0	1 0		1	0	-
Hourly Total	4	179	2		185	1	1	0	5 (7	4	185	0 0	189	1	2 0		5	0	-
3:00PM	1	76		0	79	1	_	1	2 (12	2	69	0 0	71	2	0 0		0	0	-
3:15PM	0	90	1		91	0		0	1 (24	1	63	2 0	66	4	2 0		2	0	-
3:30PM								0	1 (3		0 0	66	1	1 0		2	0	-
	1	75	1		77	0					8		63								_
3:45PM	1	82	1	0	84	0		0	0 (2	2	52	1 0	55	0	0 0		0	0	-
Hourly Total	3	323	5		331	1	3	1	4 (46	8	247	3 0	258	7	3 0		4	0	-
4:00PM	1	109	2	0	112	0	1	0	1 () 2	2	6	66	1 0	73	0	0 0	0 0	0	0	-
4:15PM	3	110	3	0	116	0	1	0	0 () 1	2	3	37	2 0	42	1	0 0	1 0	1	1	:
4:30PM	1	109	3	0	113	0	1	0	2 () 3	2	3	67	0 0	70	0	0 0	0 0	0	1	
4:45PM	0	92	3	0	95	0	1	0	3 () 4	2	5	55	0 0	60	1	0 0	1 0	1	0	
Hourly Total	5	420	11	0	436	0	4	0	6 (10	8	17	225	3 0	245	2	0 0	2 0	2	2	
5:00PM	1	94	0	0	95	0	0	0	1 () 1	2	3	46	0 0	49	0	0 0	1 0	1	2	
5:15PM	1	102	1	0	104	0	2	0	1 () 3	4	1	61	1 0	63	1	0 0	1 0	1	0	
5:30PM	0	74	2	0	76	1	1	0	1 () 2	9	2	41	1 0	44	2	0 0	0 0	0	0	
5:45PM	1	58	1	0	60	0	0	1	2 () 3	1	1	32	0 0	33	1	0 0	2 0	2	0	T
Hourly Total	3	328	4	0	335	1	3	1	5 (9	16	7	180	2 0	189	4	0 0	4 0	4	2	
Total	20	1647	28	0	1695	8	24	2	36 (62	120	40	1298	8 0	1346	21	10 0	15 0	25	8	3
	_		1.7%		1055	0			58.1% 0%		120	3.0%		0.6% 0%	1340	21		60.0% 0%	23	0	3
% Approach % Total		52.7%			-4 20/			0.1%	1.2% 0%			1.3%		0.3% 0%	42.00/		0.3% 0%		0.8%		┝
	0.6%			0%:								1.5%									\vdash
Motorcycles		10	0		10		0	0	0 (-	8	0 0	8		0 0	0 0	0		_
% Motorcycles		0.6%	0%		0.6%		0%	0%	0% 0%				0.6%	0% 0%	400=		0% 0%		0%		0.
Lights	_	1598	28		1643		24	0	36 (-	_	1261	8 0			6 0		20	-	3
% Lights	-						100%		100% 0%		-			100% 0%				93.3% 0%		-	96
Single-Unit Trucks	3	16	0		19	-	0	0	0 (-	1	14	0 0	15	-	2 0			-	
% Single-Unit Trucks	+	1.0%			1.1%	-	0%	0%	0% 0%		-	2.5%		0% 0%		-	20.0% 0%			-	1.
Articulated Trucks	0	1		0	1	-	0	0	0 (-	0	0	0 0	0	-	0 0	0 0		-	
% Articulated Trucks	0%	0.1%			0.1%	-	0%	0%	0% 0%		-	0%	0%	0% 0%	0%	-	0% 0%			-	
Buses	0	7	0	0	7	-	0	0	0 (0	-	0	9	0 0	9	-	0 0	0 0		-	
% Buses	0%	0.4%	0%	0%	0.4%	-	0%	0%	0% 0%	6 0%	-	0%	0.7%	0% 0%	0.7%	-	0% 0%	0% 0%	0%	-	0.
Bicycles on Road	0	15	0	0	15	_	0	2	0 () 2		1	6	0 0	7		2 0	1 0	3		L
% Bicycles on Road	0%	0.9%	0%	0%	0.9%	-	0% 1	100%	0% 0%	5 3.2%	-	2.5%	0.5%	0% 0%	0.5%	-	20.0% 0%	6.7% 0%	12.0%	-	0.
Pedestrians	-	-	-	-	-	8	-	-	_		108	-	-		-	19			-	8	Г
% Pedestrians	-	-	-	-	-	100%	-	-	_		90.0%	-	-		-	90.5%			-	100%	
Bicycles on Crosswalk	_	_	-	_	_	0	-	_	_		12	-	-		-	2				0	-
DICYCIES OII CIOSSWAIK																					

^{*}Pedestrians and Bicycles on Crosswalk. L: Left, R: Right, T: Thru, U: U-Turn

Wed Oct 26, 2022

Full Length (7:30 AM-9:30 AM, 2 PM-6 PM) All Classes (Motorcycles, Lights, Single-Unit Trucks, Articulated Trucks, Buses, Pedestrians, Bicycles on Road, Bicycles on Crosswalk) All Movements

ID: 1013248, Location: 48.469323, -123.398981,

Site Code: TIN001312

[W] Daffodil Ave

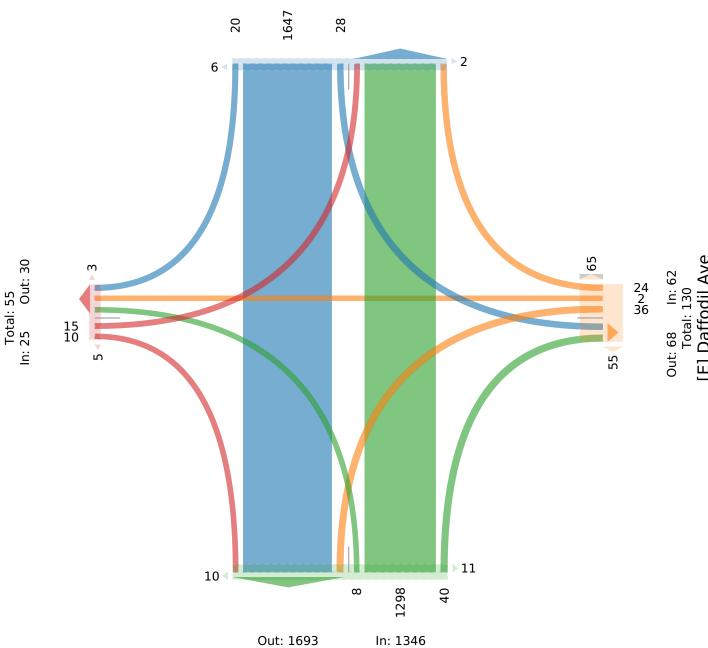


McElhanney

Provided by: McElhanney Kamloops 710 Laval Crescent, Kamloops, BC, V2C5P3, CA

[N] Marigold Rd





Total: 3039

Wed Oct 26, 2022 AM Peak (8:15 AM - 9:15 AM) All Classes (Motorcycles, Lights, Single-Unit Trucks, Articulated Trucks, Buses, Pedestrians, Bicycles on Road, Bicycles on Crosswalk) All Movements

ID: 1013248, Location: 48.469323, -123.398981,

Site Code: TIN001312



McElhanney

Provided by: McElhanney Kamloops 710 Laval Crescent, Kamloops, BC, V2C5P3, CA

Leg	Marigo	ld Rd					Daffodi	l Av	⁄e				Marigo	old Rd					Daf	fodil	Ave				
Direction	Southb	ound					Westbo	und					Northb	ound					East	bou	nd				
Time	R	T	L	U	App	Ped*	R	Т	L	U	App	Ped*	R	T	L	U	App	Ped*	R	Т	L	U	App	Ped*	Int
2022-10-26 8:15AM	1	63	0	0	64	1	3	0	2	0	5	13	1	84	0	0	85	0	0	0	1	0	1	1	155
8:30AM	0	52	1	0	53	0	1	0	2	0	3	5	1	90	0	0	91	1	0	0	0	0	0	1	147
8:45AM	0	56	0	0	56	0	2	0	1	0	3	1	1	72	0	0	73	0	0	0	1	0	1	0	133
9:00AM	2	63	3	0	68	0	0	0	0	0	0	3	0	50	0	0	50	0	0	0	1	0	1	0	119
Total	3	234	4	0	241	1	6	0	5	0	11	22	3	296	0	0	299	1	0	0	3	0	3	2	554
% Approach	1.2%	97.1%	1.7%	0%	-	-	54.5%	0% 4	45.5% ()%	-	-	1.0%	99.0%	0% (0%	-	-	0%	0%	100%	0%	-	-	-
% Total	0.5%	42.2%	0.7%	0%	43.5%	-	1.1%	0%	0.9% ()%	2.0%	-	0.5%	53.4%	0% (0% 5	54.0%	-	0%	0%	0.5%	0%	0.5%	-	-
PHF	0.375	0.909	0.333	-	0.868	-	0.500	-	0.625	-	0.550	-	0.750	0.817	-	-	0.816	-	-	- (0.750	- (0.750	-	0.906
Motorcycles	0	1	0	0	1	-	0	0	0	0	0	-	0	2	0	0	2	-	0	0	0	0	0	-	3
% Motorcycles	0%	0.4%	0%	0%	0.4%	-	0%	0%	0% ()%	0%	-	0%	0.7%	0% (0%	0.7%	-	0%	0%	0%	0%	0%	-	0.5%
Lights	1	223	4	0	228	-	6	0	5	0	11	-	3	286	0	0	289	-	0	0	3	0	3	-	531
% Lights	33.3%	95.3%	100%	0% 9	94.6%	-	100%	0%	100% ()%	100%	-	100%	96.6%	0% (0% 9	96.7%	-	0%	0% :	100%	0% 1	100%	-	95.8%
Single-Unit Trucks	2	2	0	0	4	-	0	0	0	0	0	-	0	3	0	0	3	-	0	0	0	0	0	-	7
% Single-Unit Trucks	66.7%	0.9%	0%	0%	1.7%	-	0%	0%	0% ()%	0%	-	0%	1.0%	0% (0%	1.0%	-	0%	0%	0%	0%	0%	-	1.3%
Articulated Trucks	0	0	0	0	0	-	0	0	0	0	0	-	0	0	0	0	0	-	0	0	0	0	0	-	0
% Articulated Trucks	0%	0%	0%	0%	0%	-	0%	0%	0% ()%	0%	-	0%	0%	0% (0%	0%	-	0%	0%	0%	0%	0%	-	0%
Buses	0	3	0	0	3	-	0	0	0	0	0	-	0	3	0	0	3	-	0	0	0	0	0	-	6
% Buses	0%	1.3%	0%	0%	1.2%	-	0%	0%	0% ()%	0%	-	0%	1.0%	0% (0%	1.0%	-	0%	0%	0%	0%	0%	-	1.1%
Bicycles on Road	0	5	0	0	5	-	0	0	0	0	0	-	0	2	0	0	2	-	0	0	0	0	0	-	7
% Bicycles on Road	0%	2.1%	0%	0%	2.1%	-	0%	0%	0% ()%	0%	-	0%	0.7%	0% (0%	0.7%	-	0%	0%	0%	0%	0%	-	1.3%
Pedestrians	-	-	-	-	-	1	-	-	-	-	-	20	-	-	-	-	-	1	-	-	-	-	-	2	
% Pedestrians	-	-	-	-	-	100%	-	-	-	-	- !	90.9%	-	-	-	-	-	100%	-	-	-	-	- 1	100%	-
Bicycles on Crosswalk	-	-	-	-	-	0	-	-	-	-	-	2	-	-	-	-	-	0	-	-	-	-	-	0	
% Bicycles on Crosswalk	-	-	-	-	-	0%	-	-	-	-	-	9.1%	-	-	-	-	-	0%		-	-	-	-	0%	

^{*}Pedestrians and Bicycles on Crosswalk. L: Left, R: Right, T: Thru, U: U-Turn

Wed Oct 26, 2022 AM Peak (8:15 AM - 9:15 AM) All Classes (Motorcycles, Lights, Single-Unit Trucks, Articulated Trucks, Buses, Pedestrians, Bicycles on Road, Bicycles on Crosswalk) All Movements

ID: 1013248, Location: 48.469323, -123.398981,

Site Code: TIN001312

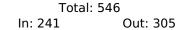
[W] Daffodil Ave

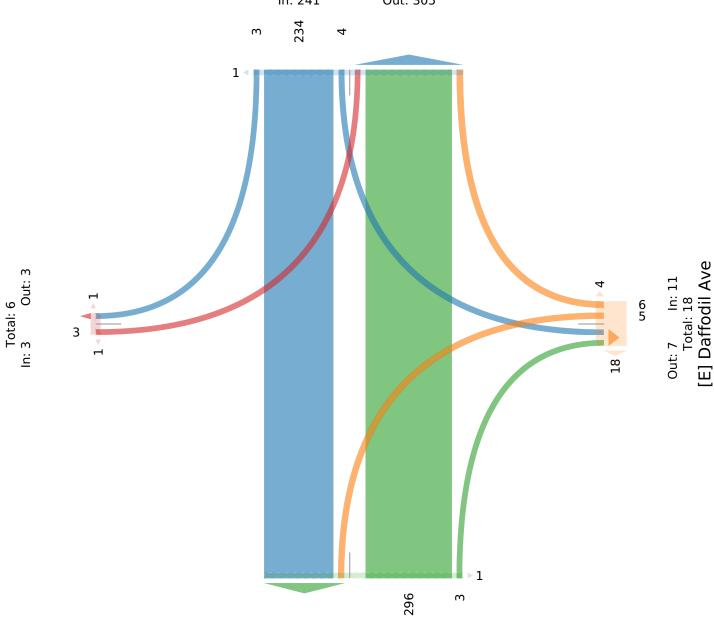


McElhanney

Provided by: McElhanney Kamloops 710 Laval Crescent, Kamloops, BC, V2C5P3, CA

[N] Marigold Rd





Out: 239 In: 299 Total: 538 [S] Marigold Rd

Wed Oct 26, 2022

PM Peak (4 PM - 5 PM) - Overall Peak Hour All Classes (Motorcycles, Lights, Single-Unit Trucks, Articulated Trucks, Buses, Pedestrians, Bicycles on Road, Bicycles on Crosswalk)

All Movements

ID: 1013248, Location: 48.469323, -123.398981, Site

Code: TIN001312



McElhanney

Provided by: McElhanney Kamloops 710 Laval Crescent, Kamloops, BC, V2C5P3, CA

Leg	Marig	old Rd					Daffodi	l A	ve				Marigo	ld Rd					Daf	fodi	l Ave				
Direction	South	oound					Westbo	und	l				Northb	ound					Eas	tbou	nd				
Time	R	T	L	U	App P	ed*	R	T	L	U	App	Ped*	R	Т	L	U	App	Ped*	R	Т	L	U	App	Ped*	Int
2022-10-26 4:00PM	1	109	2	0	112	0	1	0	1	0	2	2	6	66	1	0	73	0	0	0	0	0	0	0	187
4:15PM	3	110	3	0	116	0	1	0	0	0	1	2	3	37	2	0	42	1	0	0	1	0	1	1	160
4:30PM	1	109	3	0	113	0	1	0	2	0	3	2	3	67	0	0	70	0	0	0	0	0	0	1	186
4:45PM	0	92	3	0	95	0	1	0	3	0	4	2	5	55	0	0	60	1	0	0	1	0	1	0	160
Total	5	420	11	0	436	0	4	0	6	0	10	8	17	225	3	0	245	2	0	0	2	0	2	2	693
% Approach	1.1%	96.3%	2.5%	0%	-	-	40.0%)%	60.0% ()%	-	-	6.9%	91.8%	1.2%	0%	-	-	0%	0%	100%)%	-	-	-
% Total	0.7%	60.6%	1.6%	0% (62.9%	-	0.6%)%	0.9% ()%	1.4%	-	2.5%	32.5%	0.4%	0%	35.4%	-	0%	0%	0.3%)%	0.3%	-	-
PHF	0.417	0.954	0.917	-	0.939	-	1.000	-	0.500	- (0.625	-	0.708	0.836	0.375	-	0.836	-	-	-	0.250	-	0.250	-	0.918
Motorcycles	0	1	0	0	1	-	0	0	0	0	0	-	0	1	0	0	1	-	0	0	0	0	0	-	2
% Motorcycles	0%	0.2%	0%	0%	0.2%	-	0%)%	0% ()%	0%	-	0%	0.4%	0%	0%	0.4%	-	0%	0%	0% ()%	0%	-	0.3%
Lights	5	412	11	0	428	-	4	0	6	0	10	-	16	219	3	0	238	-	0	0	1	0	1	-	677
% Lights	100%	98.1%	100%	0% 9	98.2%	-	100%)%	100% ()%	100%	-	94.1%	97.3%	100%	0% !	97.1%	-	0%	0%	50.0%)% !	50.0%	- !	97.7%
Single-Unit Trucks	0	2	0	0	2	-	0	0	0	0	0	-	1	3	0	0	4	-	0	0	0	0	0	-	6
% Single-Unit Trucks	0%	0.5%	0%	0%	0.5%	-	0%)%	0% ()%	0%	-	5.9%	1.3%	0%	0%	1.6%	-	0%	0%	0% ()%	0%	-	0.9%
Articulated Trucks	0	0	0	0	0	-	0	0	0	0	0	-	0	0	0	0	0	-	0	0	0	0	0	-	0
% Articulated Trucks	0%	0%	0%	0%	0%	-	0%)%	0% ()%	0%	-	0%	0%	0%	0%	0%	-	0%	0%	0% ()%	0%	-	0%
Buses	0	1	0	0	1	-	0	0	0	0	0	-	0	1	0	0	1	-	0	0	0	0	0	-	2
% Buses	0%	0.2%	0%	0%	0.2%	-	0% ()%	0% ()%	0%	-	0%	0.4%	0%	0%	0.4%	-	0%	0%	0% ()%	0%	-	0.3%
Bicycles on Road	0	4	0	0	4	-	0	0	0	0	0	-	0	1	0	0	1	-	0	0	1	0	1	-	6
% Bicycles on Road	0%	1.0%	0%	0%	0.9%	-	0%)%	0% ()%	0%	-	0%	0.4%	0%	0%	0.4%	-	0%	0%	50.0%)% !	50.0%	-	0.9%
Pedestrians	-	-	-	-	-	0	-	-	-	-	-	5	-	-	-	-	-	2	-	-	-	-	-	2	
% Pedestrians	-	-	-	-	-	-	-	-	-	-	- (62.5%	-	-	-	-	-	100%	-	-	-	-	- 1	100%	-
Bicycles on Crosswalk	-	-	-	-	-	0	-	-	-	-	-	3	-	-	-	-	-	0	-	-	-	-	-	0	
% Bicycles on Crosswalk	-	-	-	-	-	-	-	-	-	-	- 3	37.5%	-	-	-	-	-	0%	-	-	-	-	-	0%	-

^{*}Pedestrians and Bicycles on Crosswalk. L: Left, R: Right, T: Thru, U: U-Turn

Wed Oct 26, 2022

PM Peak (4 PM - 5 PM) - Overall Peak Hour All Classes (Motorcycles, Lights, Single-Unit Trucks, Articulated Trucks, Buses, Pedestrians, Bicycles on Road, Bicycles on Crosswalk) All Movements

ID: 1013248, Location: 48.469323, -123.398981,

Site Code: TIN001312

[W] Daffodil Ave

In: 2



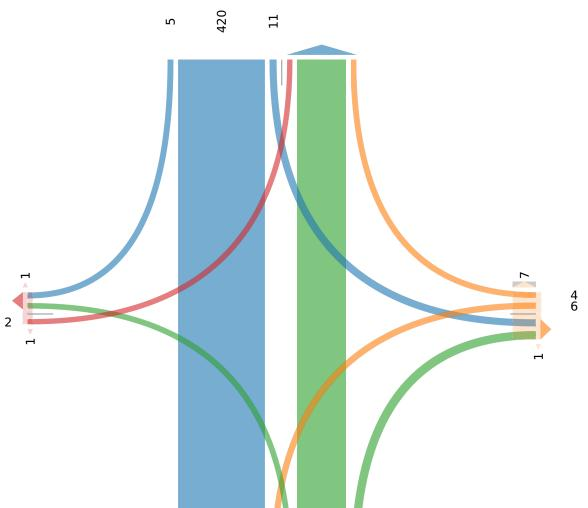
McElhanney

Provided by: McElhanney Kamloops 710 Laval Crescent, Kamloops, BC, V2C5P3, CA



Total: 667

In: 436 Out: 231



Out: 426 In: 245 Total: 671 [S] Marigold Rd

17

1

[E] Daffodil Ave